
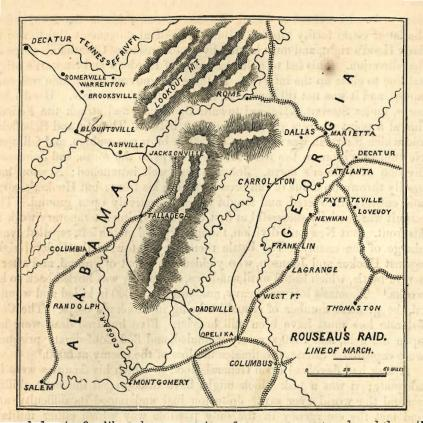


7 P




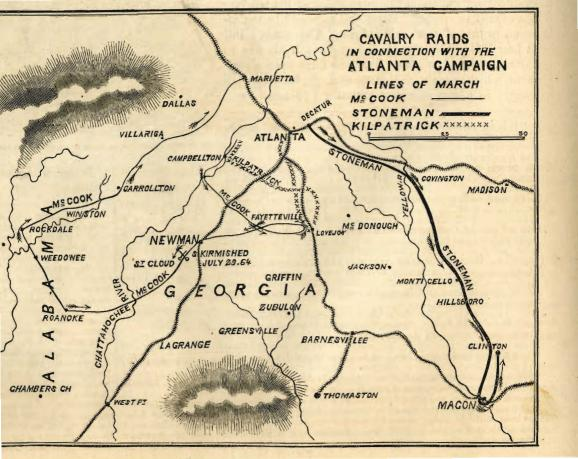
MAP OF THE ATLANTA CAMPAIGN.




















ATLANTA, GEORGIA.










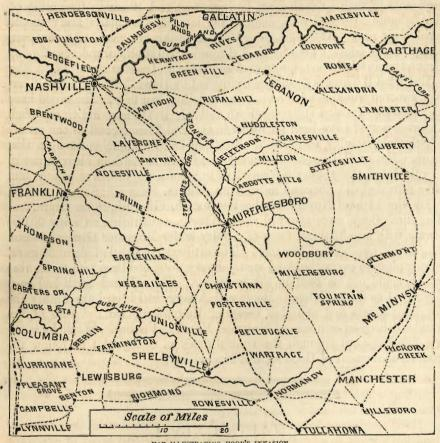





HOOD'S ATTACK ON ALLATOUNA.



DESTRUCTION OF THE DÉPOTS, PUBLIC BUILDINGS, AND MANUFACTORIES AT ATLANTA.



MAP ILLUSTRATING HOOD'S INVASION.




THE FOURTEENTH AND TWENTIETH CORPS MOVING OUT OF ATLANTA.









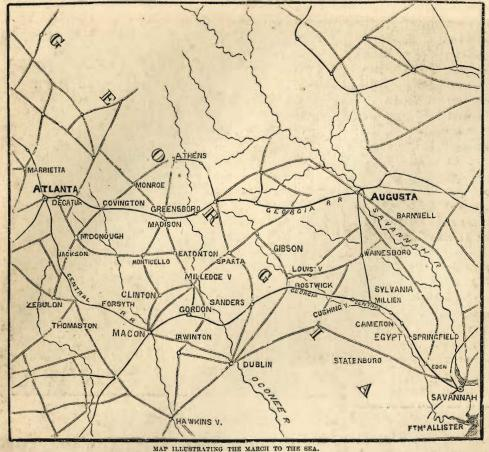
EXTERIOR VIEW OF THE PRISON PEN AT MILLEN.




INTERIOR VIEW OF THE PRISON PEN AT MILLEN.



DESTRUCTION OF MILLEN JUNCTION.









FORT MCALLISTER.




ASSAULT ON FORT MCALLISTER.



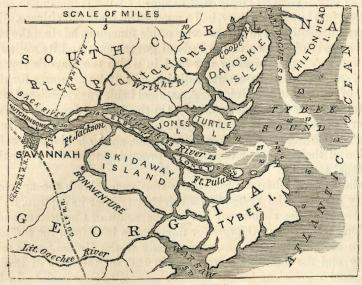










SHERMAN'S HEADQUARTERS AT SAVANNAIL.





APPROACHES TO SAVANNAH.







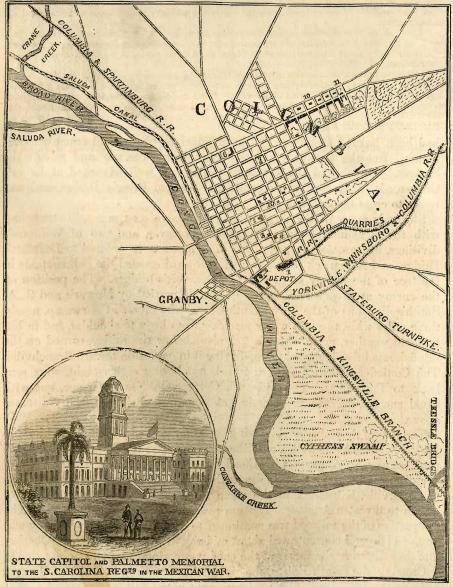














PLAN OF COLUMBIA, SOUTH CAROLINA.







COLUMBIA ON FIRE.
















1, Charleston and Savannah Railroad.—2. Ashley River.—3. Charleston.—4. Cooper River.—5. Wando River.—6. Castle Pinckney.—7. Fort Sunter.—10. Fort Sunter.—12. Battery Gregg (Cummings's Point).—13. Fort Wagner.—14. General Gillmore; advanced Batteries.—15. Captured Works (Morris's Island).—16. Light-house Inlet.—27. Union Battery (Folly Island).—18. Iron-clads and Wooden Ships.—19. Hotel.—26. Sullivan's Island and Robel Batteries.—21. Mount Pleasant.—23. Breach Inlet.—24. Shem Creek.—0, 0. Rebel Batteries on James's Island.



PORTION OF CHARLESTON EXPOSED TO THE FIRE OF THE FEDERAL FLEET.




JAMES BENNETT'S HOUSE, WHERE JOHNSTON SURRENDERED.





SMALL-ARMS SURRENDERED BY JOHNSTON.




ACCOUTREMENTS SURRENDERED BY JOHNSTON.



SMALL-ARMS SURRENDERED BY JOHNSTON.





REVIEW AT WASHINGTON.—SHERMAN'S VETERANS MARCHING